

## India Meteorological Department (Ministry of Earth Sciences)

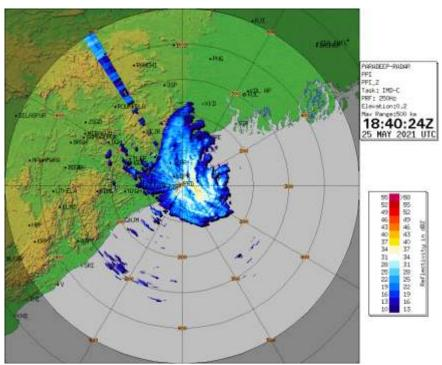
#### HOURLY UPDATE ON VERY SEVERE CYCLONIC STORM 'YAAS'

#### **BULLETIN NO. 04**

DATE: 26-05-2021 TIME OF ISSUE: 0145 HRS IST

DATE/TIME (IST) OF	BASED ON 25-05-2021 (2330 HRS IST)			
OBSERVATION	DAGED ON 23-03-2021 (2330 TING 131)			
LOCATION	THE VERY SEVERE CYCLONIC STORM 'YAAS' (PRONOUNCED			
LATITUDE/LONGITUDE	AS 'YASS') LAY CENTRED AT 2330 HRS IST OF THE 25TH MAY,			
	2021 OVER NORTHWEST BAY OF BENGAL NEAR LATITUDE			
	20.1°N AND LONGITUDE 87.8°E, ABOUT 120 KM EAST-			
	SOUTHEAST OF PARADIP, 180 KM SOUTH-SOUTHEAST OF			
	BALASORE , 170 KM SOUTH-SOUTHEAST OF DIGHA AND 120			
	KM SOUTHEAST OF DHAMRA.			
CURRENT INTENSITY NEAR CENTRE	130-140 KMPH GUSTING TO 155 KMPH			
PAST MOVEMENT	MOVED NORTH-NORTHWESTWARDS WITH A SPEED OF 12 KMPH DURING PAST 06 HOURS.			
FORECAST MOVEMENT	IT IS LIKELY TO MOVE NORTH-NORTHWESTWARDS, AND			
AND INTENSITY	REACH NEAR NORTH ODISHA COAST CLOSE TO DHAMRA			
	PORT BY THE EARLY MORNING OF WEDNESDAY, THE 26TH			
	MAY. IT IS VERY LIKELY TO CROSS NORTH ODISHA-WEST			
	BENGAL COASTS BETWEEN PARADIP AND SAGAR ISLANDS			
	CLOSE TO NORTH OF DHAMRA AND SOUTH OF BALASORE,			
	DURING NOON OF WEDNESDAY, THE 26TH MAY AS A VERY			
	SEVERE CYCLONIC STORM.			
FORECAST RAINFALL	ODISHA: LIGHT TO MODERATE RAINFALL AT MOST PLACES WITH HEAVY TO VERY HEAVY RAINS AT A FEW PLACES WITH EXTREMELY HEAVY FALLS AT ISOLATED PLACES IN JAGATSINGHPUR, KENDRAPARA, JAJPUR, BHADRAK, BALASORE, MAYURBHANJ, CUTTACK, DHENKANAL, KEONJHARGARH AND HEAVY FALLS AT ISOLATED PLACES IN PURI, KHURDA, ANGUL, DEOGARH, SUNDERGARH ON 26 <sup>TH</sup> MAY.			
	WEST BENGAL: LIGHT TO MODERATE RAINFALL AT MOST PLACES WITH EXTREMELY HEAVY RAINFALL AT ISOLATED			
	PLACES OVER MEDINIPUR AND HEAVY TO VERY HEAVY			
	RAINFALL AT ISOLATED PLACES OVER JHARGRAM, BANKURA,			
	SOUTH 24 PARGANAS AND HEAVY FALLS AT ISOLATED			
	PLACES OVER PURULIA, NADIA, MURSHIDABAD, EAST			
	BARDHAMAN, HOWRAH, HOOGHLY, KOLKATA, NORTH 24			
	PARGANAS, HALDIA, DARJEELING, KALIMPONG DISTRICTS ON 26 <sup>TH</sup> MAY			

FORECAST WIND SPEED (KMPH) DURING LANDFALL	JHARKHAND: LIGHT TO MODERATE RAINFALL AT MOST PLACES WITH HEAVY TO VERY HEAVY RAINFALL AND EXTREMELY HEAVY FALLS AT ISOLATED PLACES ON 26 <sup>TH</sup> & 27 <sup>TH</sup> MAY.  130-140 KMPH GUSTTING TO 155 KMPH ALONG AND OFF KENDRAPARA, BHADRAK AND BALASORE DISTRICTS.
FORECAST STORM SURGE	TIDAL WAVES OF HEIGHT 2-4 METERS ABOVE ASTRONOMICAL TIDE ARE LIKELY TO INUNDATE LOW LYING AREAS OF BALASORE, BHADRAK AND ABOUT 2 METERS ABOVE ASTRONOMICAL TIDE ARE LIKELY TO INUNDATE LOW LYING AREAS OF MEDINIPUR, SOUTH 24 PARGANAS, KENDRAPARA & JAGATSINGHPUR DISTRICTS AROUND THE TIME OF LANDFALL.
REALISED WEATHER	WIND REPORTED AT 2330 HOURS IST OF 25.05.2021 IN KMPH: 70-80 KMPH GUSTING To 90 KMPH PREVAILS ALONG AND OFF NORTH ODISHA COAST. PARADIP- 48, BHUBANESHWAR-31, BALASORE-33, GOPALPUR- 15, PURI-15 AND CHANDBALI-59. RAINFALL IN CM (REPORTED DURING 0830 HOURS IST OF 25.05.2021 TO 2330 HOURS IST OF 25.05.2021): ODISHA:- BALASORE-1, CHANDABALI- 9.3, PARADIP-10.3, BHUBANESHWAR-1.5 AND PURI-1.6. WEST BENGAL: DIGHA-2.3 and DIAMOND HARBOUR-1.1



-50

10

-10

-30

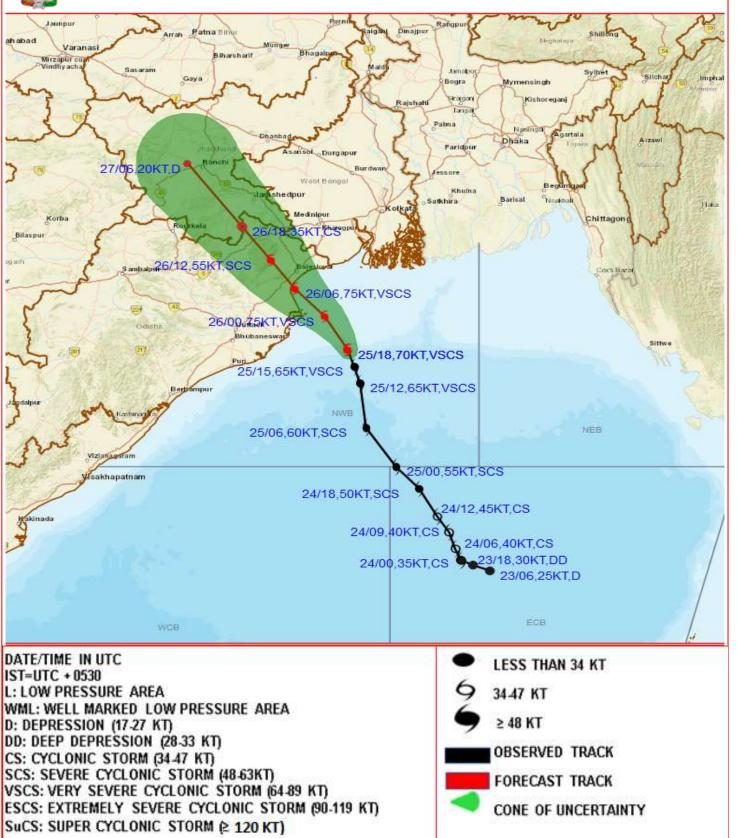
Celsius

IMD,DELHI

Latest imagery from Doppler Weather RADAR Paradip



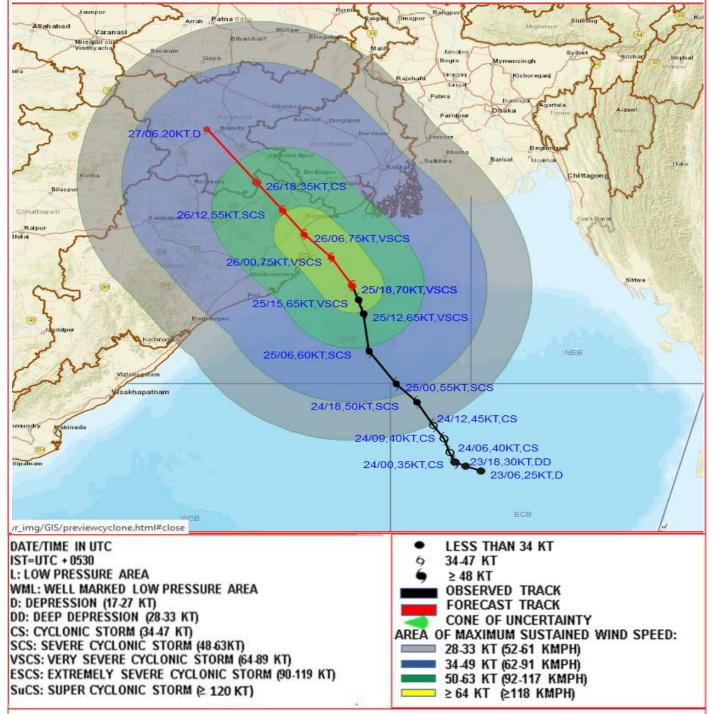
# OBSERVED AND FORECAST TRACK ALONGWITH CONE OF UNCERTAINITY OF VERY SEVERE CYCLONIC STORM "YAAS" OVER NORTHWEST BAY OF BENGAL BASED ON 1800 UTC OF 25th MAY, 2021





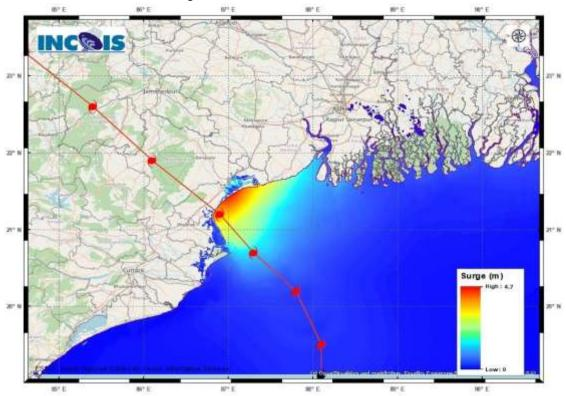
# OBSERVED AND FORECAST TRACK ALONGWITH QUADRANT WIND DISTRIBUTION OF VERY SEVERE CYCLONIC STORM "YAAS" OVER NORTHWEST BAY OF BENGAL BASED ON 1800 UTC OF 25<sup>th</sup> MAY,





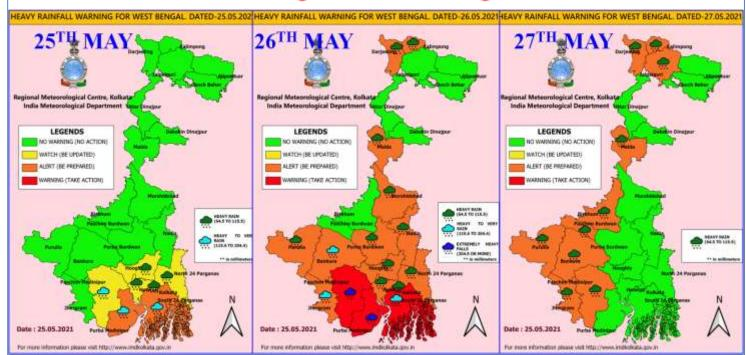
IMPACT OVER THE SEA						
MSW (knot/kmph)	Impact	Action				
28-33 (52-61)	Very rough seas	Total suspension of fishing operations				
34-49 (62-91)	High to very high seas	Total suspension of fishing operations				
50-63 (92-117)	Very high seas	Total suspension of fishing operations				
≥ 64 (≥118)	Phenomenal	Total suspension of fishing operations				

#### Storm Surge Forecast around the time of Landfall:

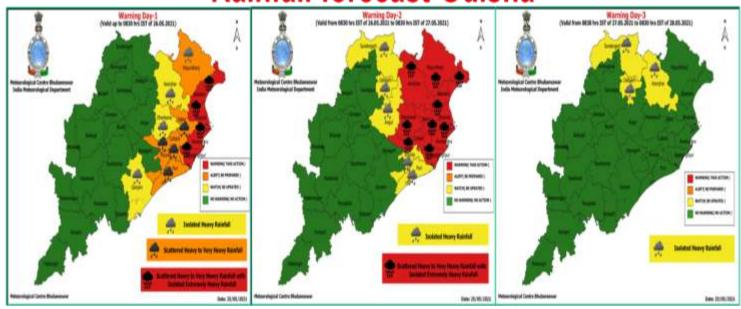


MANDAL/TALUK	DISTRICT	STATE / UNION TERRITO RY	NEAREST PLACEOF HABITATIO N	STORM SURGE (m)	EXPECTED INUNDATION EXTENT (km)
Baleshwar	Baleshwar	Odisha	Kumbhirgari	2.2-4.7	Upto 3.53
Bhadrak	Bhadrak	Odisha	Mohanpur	1.5-3.9	Upto 9.00
Jagatsinghpur	Jagatsinghapur	Odisha	Musadia	0.3-0.5	Upto 0.28
Kendraparha	Kendrapara	Odisha	Tikayat Nagar	0.2-1.7	Upto 5.47
Kanthi	Purba Medinipur	West Bengal	Safar Chata	0.5-2.9	Upto 1.50
Diamond Harbour	South 24 Parganas	West Bengal	Chakloknath	0.2-1.2	Upto 0.78
Basirhat	North 24 Parganas	West Bengal	Amlamethi	0.3-1.0	Upto 0.37
Tamluk	Purba Medinipur	West Bengal	Jamitta	0.3-1.3	Upto 0.42
Uluberiya	Haora	West Bengal	Denanchar OrphuliChar	0.3-0.5	Upto 0.42

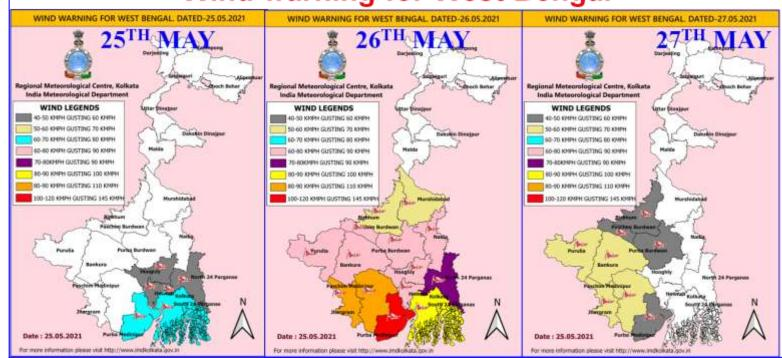
### Rainfall warning for West Bengal & Sikkim



## Rainfall forecast Odisha



### Wind warning for West Bengal



## Wind warning for Odisha

